Ordnar Licence Contra relevar comme discrep Where	awing is the copyright of Thri ace Survey Data © Crown Cop e No. 100007359. DO NOT sca ctors, Sub Contractors and Su at dimensions and levels of th encing any shop drawings or l bancies should be recorded to applicable this drawing is to nsultants' drawings.	pyright. All right ale from this dra uppliers are to c e site and build puilding work. A the Architect.	s reserv awing. heck all ling befo ny	ed. vre
REV	DESCRIPTION	DATE	AUTHOR	CHK'D
А	Status changed to Planning	24.10.18	КК	RP
в	loound for planning	22 11 12	ĸĸ	DD

Issued for planning 23.11.18 KK RP В 12.11.19 Issued for planning KK KK С



-	thrive.	
	architects	
	Portishead Office usiness Park, Bristol Road, F 01794 367276 www.t	
PROJECT		
Land at Cuf	fley Hill	
Goffs Oak		
DRAWING		
Affordable H	Housing Layo	ut
SCALE	DATE	AUTHOR CHK'D
1:500 @ A1	August 18	SC
JOB NO.	DRAWING NO.	REV
COUN180506	6 AHL.01	С
CLIENT REF.		

NOTES	
This drawin	a is the con

This drawing is the copyright of Thrive Ltd ©. All rights reserved.Ordnance Survey Data © Crown Copyright. All rights reserved.Licence No. 100007359. DO NOT scale from this drawing.Contractors, Sub Contractors and Suppliers are to check allrelevant dimensions and levels of the site and building beforecommencing any shop drawings or building work. Anydiscrepancies should be recorded to the Architect.Where applicable this drawing is to be read in conjunction withthe Consultants' drawings.REVDESCRIPTIONDATEAUTHORCHK'D

	1			
А	Status changed to Planning	11.10.18	KK	RP
В	Issued for planning	23.11.18	KK	RP
B1	Issued for planning	23.09.19	KK	
B2	Issued for planning	23.10.19	KK	
С	Issued for planning	12.11.19	KK	



B2

С

Issued for planning

Issued for planning

Ordnan Licence Contra relevan comme discrep Where	rawing is the copyright of The nce Survey Data © Crown C e No. 100007359. DO NOT s actors, Sub Contractors and s nt dimensions and levels of t encing any shop drawings or pancies should be recorded t applicable this drawing is to nsultants' drawings.	opyright. All right cale from this dra Suppliers are to c the site and build building work. A to the Architect.	ts reserv awing. check all ding befo	ved. pre
REV	DESCRIPTION	DATE	AUTHOR	CHK'D
А	Status changed to Planning	11.10.18	KK	RP
В	Issued for planning	23.11.18	KK	RP
B1	Issued for planning	23.09.19	KK	

23.10.19

12.11.19

KK KK



t	nrive.		
а	rchitects		
Unit 5, Middle Bridge Busine			BS20 6PN ects.co.uk
ROJECT Land at Cuffle	ey Hill		
Goffs Oak			
For: Countrysid	e Properties		
orawing Site Layout			
SCALE	DATE	AUTHOR	R CHK'D
1:500 @ A1	Jun 18	KK	ΤW
OB NO.	DRAWING NO.		REV
COUN180506	SL.01		С
CLIENT REF.			

D

Issued for planning

Ordna Licenc Contra releva comm discre Where	rawing is the copyright of The nce Survey Data © Crown Co e No. 100007359. DO NOT state actors, Sub Contractors and nt dimensions and levels of encing any shop drawings of pancies should be recorded to applicable this drawing is to posultants' drawings.	opyright. All right scale from this dra Suppliers are to o the site and build r building work. A to the Architect.	ts reserv awing. heck all ling befo ny	ved. ore
REV	DESCRIPTION	DATE	AUTHOR	CHK'D
А	Status changed to Planning	24.10.18	KK	RP
В	Issued for planning	23.11.18	КК	RP
С	Issued for planning	07.01.19	KK	RP

12.11.19

KK RP





С

This dr	awing is the copyright of Thri	ive Ltd ©. All rig	hts rese	erved.
Ordnan	ice Survey Data © Crown Co	pyright. All right	s reserv	ed.
Licence	e No. 100007359. DO NOT sc	ale from this dra	awing.	
Contra	ctors, Sub Contractors and Su	uppliers are to c	heck all	
relevant dimensions and levels of the site and building before				
commencing any shop drawings or building work. Any				
discrepancies should be recorded to the Architect.				
Where applicable this drawing is to be read in conjunction with				
the Consultants' drawings.				
REV	DESCRIPTION	DATE	AUTHOR	CHK'D
A	Status changed to Planning	24.10.18	KK	RP
В	Issued for planning	23.11.18	KK	RP

12.11.19

KK

KK

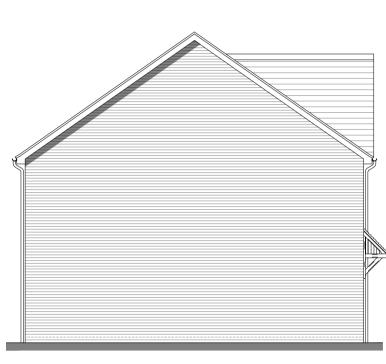
Issued for planning



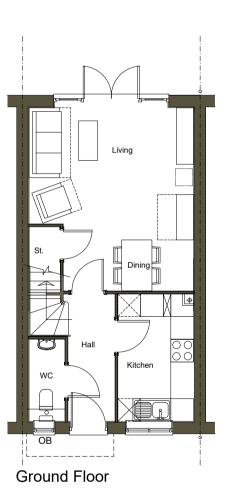


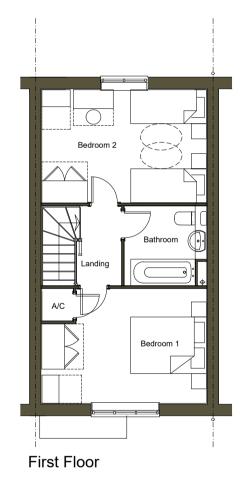


Front Elevation



Side Elevation







Housetype HT	2B AFF	Variation	2	PLOT No
Bedrooms	2	Persons	4	As Draw
Sq.ft	775	Sq.m	72	Handed

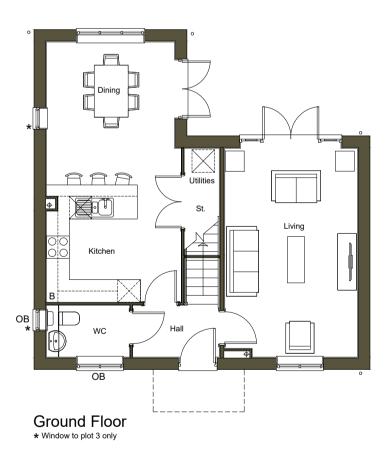
No. awn - 54, 57

Ordna Licen Contr dime any s recor	drawing is the copyright ance Survey Data © C ce No. 100007359. DC ractors, Sub Contractor nsions and levels of the shop drawings or buildi ded to the Architect. re applicable this drawi	rown Copyright. Al NOT scale from the s and Suppliers and site and building ng work. Any discu	Il rights reserve his drawing. re to check all i g before comme repancies shou	ed. relevant encing Id be
	ultants' drawings.			
REV	DESCRIPTION Status changed to pla	DATE		R CHK'D
В	Changes as per layou			
	scale 1:100	4m	6m	
		NTRY es People L		E
	PL	ANNIN	IG	
		∧YÍVe rchitects		
	5, Middle Bridge Busine	tishead Office ss Park, Bristol Roa 94 367276 ww	d, Portishead, E w.thrivearchited	3S20 6PN cts.co.uk
t: 01	ECT			
t: 01 PROJI	^{ECT} nd at Cuffle ffs Oak	y Hill		
t: 01 PROJI Lai Go DRAV HT	nd at Cuffle ffs Oak	fordable	S	
t: 01 PROJI Lai Goo DRAV HT Flo Op SCAL 1:1	nd at Cuffle ffs Oak - 2BH - Af oor Plans & otion 1 & 2	fordable Elevation DATE August 18 DRAWING NO.	AUTHOR B SC	





Front Elevation



Housetype	307	Variation		PLOT No.
Bedrooms	3	Persons	5	As Drawn - 16
Sq.ft	1190	Sq.m	110.6	Handed - 3,28

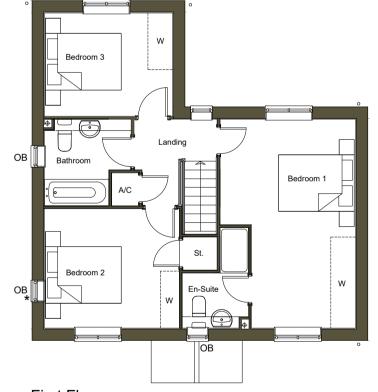
A1








* Window to plot 3 only



First Floor * Window to plot 3 only

OB





 404
 Variation
 PLOT No.

 4
 Persons
 6

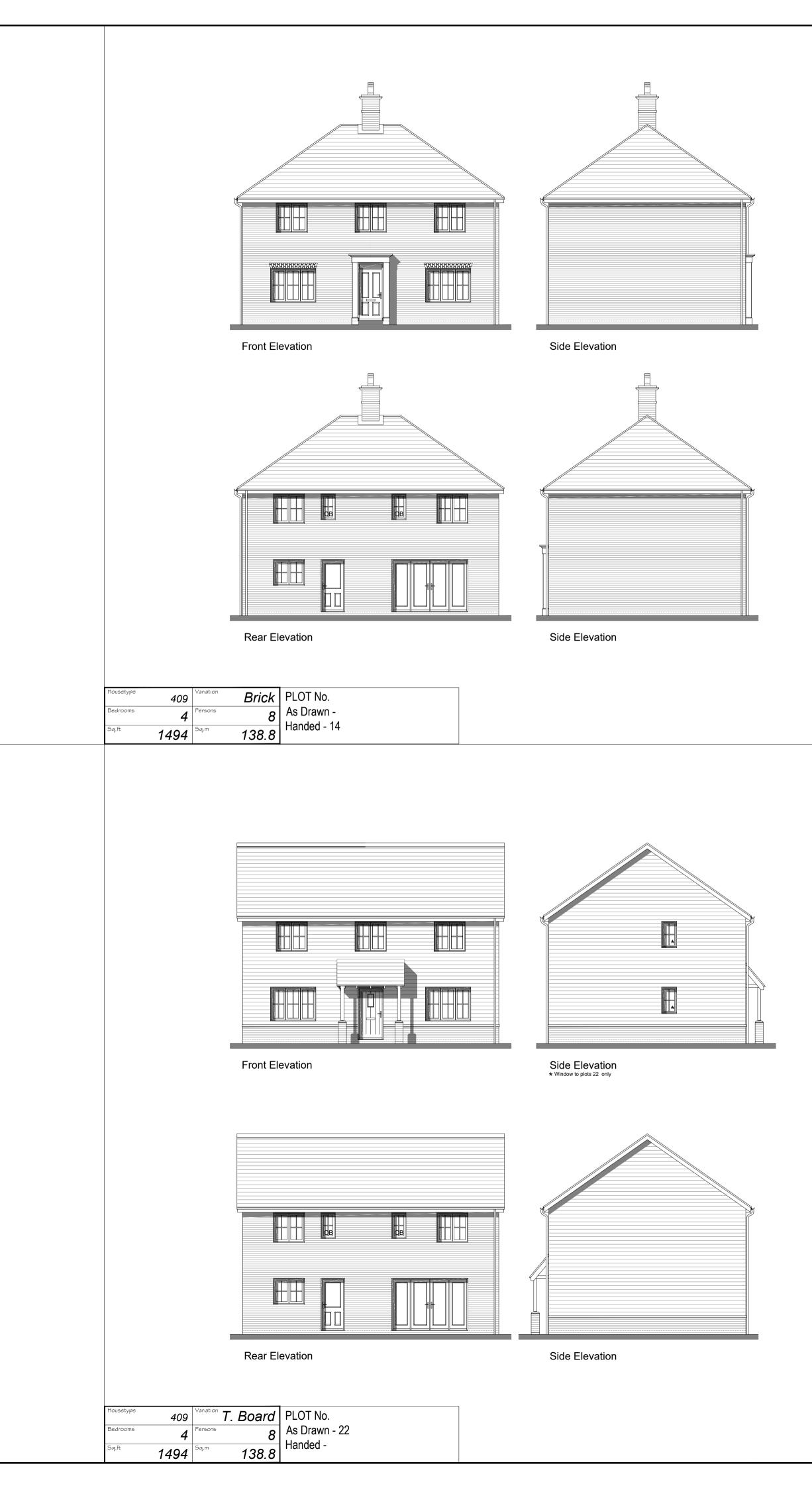
 1281
 Sq.m
 119



NOTES
This drawing is the copyright of Thrive Ltd ©. All rights reserved.
Ordnance Survey Data © Crown Copyright. All rights reserved. Licence No. 100007359. DO NOT scale from this drawing.
Contractors, Sub Contractors and Suppliers are to check all relevant
dimensions and levels of the site and building before commencing any shop drawings or building work. Any discrepancies should be
recorded to the Architect.
Where applicable this drawing is to be read in conjunction with the Consultants' drawings.
REV DESCRIPTION DATE AUTHOR CHK'D
A Status changed to planning 24.10.18 KK
B Changes as per layout 12.11.19 KK
scale 1:100
0 2m 4m 6m
COUNTRYSIDE
COUNTRISIDE
Diana Dan Ind
Places People Love
Places People Love
Places People Love PLANNING
PLANNING
PLANNING
PLANNING
PLANNING thrite.
PLANNING
<section-header></section-header>
PLANNING
<section-header></section-header>
<section-header>PLANNINGUnit Strengther Business Park, Bristol Road, Portishead, BS20 GPDto 1275 407000to 1275 407000</section-header>
<section-header><section-header><section-header><section-header><section-header><text><text><text><text></text></text></text></text></section-header></section-header></section-header></section-header></section-header>
<section-header><section-header><section-header><section-header><section-header><text><text><text></text></text></text></section-header></section-header></section-header></section-header></section-header>
<section-header><section-header><section-header><section-header><section-header><text><text><text><text></text></text></text></text></section-header></section-header></section-header></section-header></section-header>
<section-header>PLANNINGPLANNINGImage: product of the produ</section-header>
<section-header>PLANNINGPLANNINGImage: product of the produ</section-header>
PLANNINGPL
<section-header>PLANNINGPLANNINGImage: product of the produ</section-header>
PLANNINGPL
PLANNINGPL
PLANNINGImage: Display state of the
PLANNING PLANNING Image: Constraint of the second secon
PLANNINGImage: Display state of the
PLANNING PLANNING Image: product of the state of
PLANNING PLANNING Image: state st
PLANNING PLANNING Image: product of the state of
PLANNING PLANNING Image: state st
PLANNING PLANNING Image: state st



ousetype	409	Variation		PLOT No.
drooms	4	Persons	8	As Drawn - 22
į.ft	1494	Sq.m	138.8	Handed - 14,37



Liceno Contr dimer	ance Survey Data © ce No. 100007359. D actors, Sub Contract nsions and levels of t	ght of Thrive Ltd ©. All r Crown Copyright. All rigl O NOT scale from this d ors and Suppliers are to he site and building bef ding work. Any discrepa	nts reserved. rawing. check all relevar ore commencing
recor Wher	ded to the Architect. e applicable this drav	ving is to be read in con	
Consu	ultants' drawings.	DATE	AUTHOR CHK
A	Status changed to p		KK
В	Floor plan handed, fremoved from plot 3	flank windows 09.11.18 57.	КК
С	Changes as per lay		KK
	scale 1:100		
	0	2m 4m	6m
	COU	NTRY S	IDE
		es People Lov	
	P	LANNING	3
	t	hrive.	
Unit	Pc	architects ortishead Office ess Park, Bristol Road, Pc	ortishead, BS20 6
PROJ	ECT	794 367276 www.th	rıvearchitects.co.ı
	nd at Cufflo ffs Oak	ey ⊓III	
draw	илд - 409		
Flc	or Plans &	Elevations	
scali 1:1	⊧ LOO @ A1		AUTHOR CHK'D
		DRAWING NO.	REV



setype	416	Variation	Render	PLOT No.
rooms	4	Persons	8	As Drawn - 13, Handed -
t	1743	Sq.m	161.9	Handed -

	NOTEC			
	NOTES This drawing is the copyright of Thrive Ltd ©. All rights reserved. Ordnance Survey Data © Crown Copyright. All rights reserved. Licence No. 100007359. DO NOT scale from this drawing. Contractors, Sub Contractors and Suppliers are to check all relevant dimensions and levels of the site and building before commencing any shop drawings or building work. Any discrepancies should be recorded to the Architect.			
	Where applicable this drawing is to be read in conjunction with the Consultants' drawings.			
	REV DESCRIPTION DATE AUTHOR CHK'D			
	AStatus changed to planning24.10.18KKBStairs simplified, sink removed in 05.11.18KK			
	ensuite.			
	C Changes as per layout 12.11.19 KK			
3				
z				
-				
	scale 1:100			
	0 2m 4m 6m			
	- v -			
	COUNTRYSIDE			
	COUNTRYSIDE Places People Love			
Ž	COUNTRYSIDE Places People Love			
	Places People Love			
	Places People Love			
	Places People Love			
	Places People Love			
	Places People Love			
	Places People Love PLANNING			
	Places People Love PLANNING			
	Places People Love PLANNING			
	Places People Love PLANNING			
	Places People Love PLANNING Unit 5, Middle Bridge Business Park, Bristol Road, Portishead, BS20 6PN			
	<section-header>Places People Love PLANNING Unit S, Middle Bridge Business Park, Bristol Road, Portishead, BS20 GPN t: 01275 407000 ft 01794 36727 www.thrivearchitects.co.uk</section-header>			
	Places People Love PLANNING Unit 5, Middle Bridge Business Park, Bristol Road, Portishead, BS20 GPN t: 01275 407000 ft. 01794 36727 www.thrivearchitects.co.uk			
	Places People Love PLANNING Unit 5, Middle Bridge Business Park, Bristol Road, Portishead, BS20 GPM t: 01275 407000 f: 01794 367276 www.thrivearchitects.co.uk			
	Places People Love PLANNING Unit 5, Middle Bridge Business Park, Bristol Road, Portishead, BS20 GPN t: 01275 407000 ft. 01794 36727 www.thrivearchitects.co.uk			
Y	Places People Love PLANNING Unit 5, Middle Bridge Business Park, Bristol Road, Portishead, BS20 GPM t: 01275 407000 f: 01794 367276 www.thrivearchitects.co.uk			
	Places People Love PLANNING Image: Constraint of the state of			
	Places People Love PLANNING Image: Constraint of the state of			
	Places People Love PLANNING Image: Constraint of the state of			
	Places People Love PLANNING PLANNING Places People Love PLANNING Places People Love Places People Love <p< td=""></p<>			
	Places People Love PLANNING PLANNING PLANNING PLANNING PLANNING Places People Love PLANNING Places People Love Places People Love PLANNING Places People Love Places People Love PLANNING HT - 4116 Floor Plans & Elevations			
or Omitied & A fortune to a for	Places People Love PLANNING PLANNING PLANNING PLANNING PROJECT DRAWING HT - 4116 Floor Plans & Elevations			
	Places People Love PLANNING PLANNING PLANNING PLANNING Protects Protects Protects Protects Protects Protects DRAWING HT - 4116 Floor Plans & Elevations			
	Places People Love PLANNING PCISING Protishead Office Unit 5, Middle Bridge Business Park, Bristol Road, Portishead, BS20 GPN 1: 01275 407000 f: 01794 367276 www.thrivearchitects.co.uk PROJECT Land at Cuffley Hill Goffs Oak DRAWING HT - 4116 Floor Plans & Elevations SCALE DATE AUTHOR CHK/D 1:100 @ A1 August 18 SC KK			
	Places People Love PLANNING Protishead Office Unit 5, Middle Bridge Business Park, Bristol Road, Portishead, BS20 GPN 1: 01275 407000 ft: 01794 36727 www.thrivearchitects.co.uk PROJECT Land at Cuffley Hill Goffs Oak DRAWING HT - 416 Floor Plans & Elevations SCALE DATE AUTHOR CHK/D 1: 100 @ A1 August 18 SC KK			



4

1806 Sq.m

Handed -

167.8



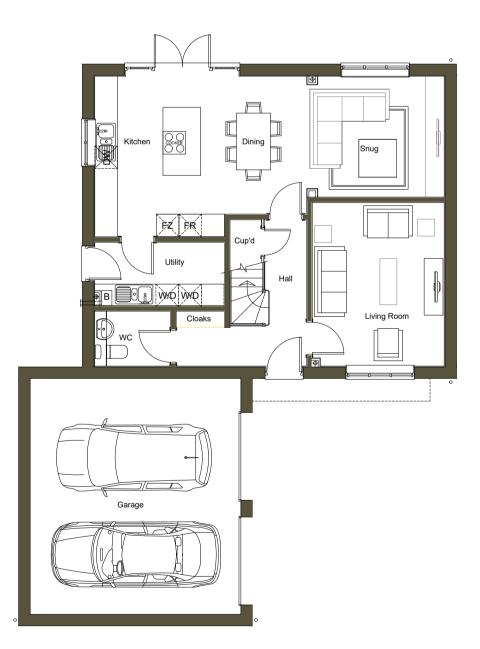
NOTES				
This drawing is the copyright of Thrive Ltd ©. All rights reserved. Ordnance Survey Data © Crown Copyright. All rights reserved. Licence No. 100007359. DO NOT scale from this drawing. Contractors, Sub Contractors and Suppliers are to check all relevant dimensions and levels of the site and building before commencing any shop drawings or building work. Any discrepancies should be recorded to the Architect. Where applicable this drawing is to be read in conjunction with the Consultants' drawings.				
REV DESCRIPTION DATE AUTHOR CHK'D A Status changed to planning 24.10.18 KK				
AStatus changed to planning24.10.18KKBChanges as per layout12.11.19KK				
scale 1:100 0 2m 4m 6m				
COUNTRYSIDE Places People Love				
PLANNING				
thrive. architects				
architects Portishead Office				
architects Portishead Office Unit 5, Middle Bridge Business Park, Bristol Road, Portishead, BS20 6PN				
architects Portishead Office Unit 5, Middle Bridge Business Park, Bristol Road, Portishead, BS20 6PN t: 01275 407000 f: 01794 367276 WWW.thrivearchitects.co.uk PROJECT Land at Cuffley Hill				
architects Portishead Office Unit 5, Middle Bridge Business Park, Bristol Road, Portishead, BS20 6PN t: 01275 407000 f: 01794 367276 WWW.thrivearchitects.co.uk PROJECT Land at Cuffley Hill Goffs Oak DRAWING HT - 417				
DRAWING HT - 417 Floor Plans & Elevations				

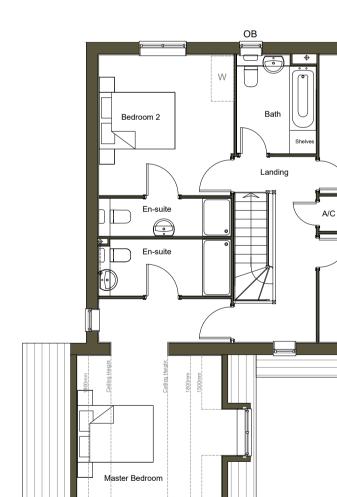




Front Elevation

A1



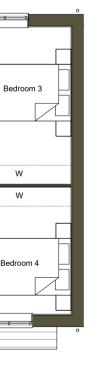


Ground Floor

First Floor

Housetype	434	Variation		PLOT No.
Bedrooms	4	Persons	8	As Drawn - 7
Sq.ft	1784	Sq.m	165.7	Handed - 23





	awing is the copyrigh				
Licence	ce Survey Data © C No. 100007359. DO	NOT scale	e from this o	drawing.	
	ctors, Sub Contractor ions and levels of the				
	op drawings or buildi d to the Architect.	ng work. A	ny discrepa	ancies sho	uld be
	applicable this drawi	ng is to be	read in cor	njunction	with the
Consult	ants' drawings.				
REV	DESCRIPTION		DATE	AUTI	HOR CHK'
А	Status changed to pla	·	24.10.18	KK	
В	Ground floor plan cha option 1. Elevations u		05.11.18	KK	
С	Changes as per layou		12.11.19	KK	
	scale 1:10	า			
					ļ
	0	2m	4m	6	im
		÷,	~		
	COUM	JTI	PY		F
	Place	s Peo	ple Lov	e e	
	DI	ΔΝ		`	
	1 6	./ \/ N			
		1 KI	ve.		
			ve.		
		rchite	octe	-	
		<mark>tishead</mark> ss Park, Br		Ortichand	BS20 60
Unit 5	Middle Bridge Busines	эя Рагк, Бг 94 367276		hrivearchit	
Unit 5, t: 012	Middle Bridge Busines 75 407000 f: 0179				
Unit 5, t: 012 PROJEC	75 407000 f: 0179				
t: 012 PROJEC	75 407000 f: 0179	y Hill			
t: 012 PROJEC	rs 407000 f: 0179	y Hill			
t: 012 PROJEC	75 407000 f: 0179 T	y Hill			
t: 012 PROJEC	rs 407000 f: 0179	y Hill			
t: 012 PROJEC	rs 407000 f: 0179	y Hill			
t: 012 PROJEC Lan Goff	d at Cuffle s Oak	y Hill			
t: 012 PROJEC Lan Goff	d at Cuffle s Oak	y Hill			
t: 012 PROJEC Lan Goff DRAWI HT	rs 407000 f: 0179 d at Cuffle s Oak				
t: 012 PROJEC Lan Goff DRAWI HT	d at Cuffle s Oak				
t: 012 PROJEC Lan Goff DRAWI HT	rs 407000 f: 0179 d at Cuffle s Oak				
t: 012 PROJEC Lan Goff DRAWI HT Floc	rs 407000 f: 0179 d at Cuffle s Oak	Eleva			
t: 012 PROJEC Lan Goff DRAWI HT Floc	rs 407000 f: 0179 d at Cuffle s Oak - 434 or Plans &	Eleva	itions	AUTHOR	
t: 012 PROJEC Lan Goff DRAWI HT Floc	rs 407000 f: 0179 d at Cuffle s Oak	Eleva			R CHK'D KK
t: 012 PROJEC Lan Goff DRAWI HT Floc SCALE 1:10	^{75 407000} f: 0179 d at Cuffle s Oak - 434 or Plans & 00 @ A1	Eleva Date Augu Drawing	st 18		
t: 012 PROJEC Lan Goff DRAWI HT Floc SCALE 1:10	^{75 407000} f: 0179 d at Cuffle s Oak - 434 or Plans & 00 @ A1	Eleva Date Augu Drawing	st 18		KK
t: 012 PROJEC Lan Goff DRAWI HT Floc SCALE 1:10	^{75 407000} f: 0179 d at Cuffle s Oak - 434 or Plans & 00 @ A1	Eleva Date Augu Drawing	st 18		KK rev