

NOTES

- 1. DO NOT SCALE FROM THIS DRAWING. WORK FROM FIGURED DIMENSIONS ONLY.
- 2. ALL DIMENSIONS, LEVELS AND SURVEY GRID CO-ORDINATES ARE TO BE CHECKED ON SITE AND THE ENGINEER NOTIFIED IMMEDIATELY OF ANY DISCREPANCIES PRIOR TO THE COMMENCEMENT OF THE WORKS.
- DRAWING HAS BEEN BASED UPON TOPOGRAPHICAL SURVEY SURV 2329 REV B PRODUCED BY COUNTRYSIDE PROPERTIES DATED 24.07.18.
- 4. DRAWING HAS BEEN BASED ON SITE LAYOUT SL.01 REV P11 BY THRIVE ARCHITECTS DATED 07.06.21

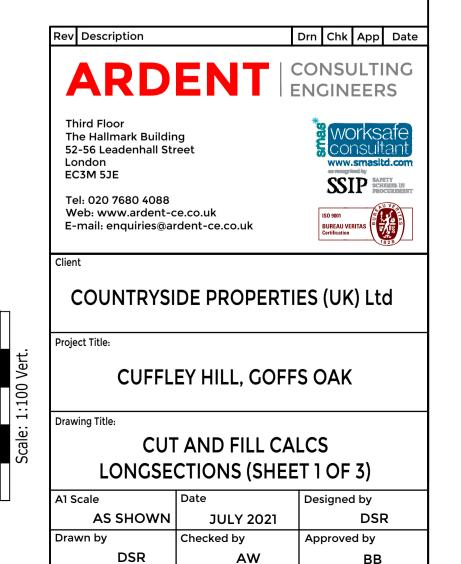
<u>LEGEND</u>

PROPOSED GROUND
----- EXISTING GROUND
----- TOPSOIL STRIP

FOR CUT AND FILL CALCULATIONS REFER TO DRAWING: C00185-ACE-IG-XX-DR-C-P005

NOT FOR CONSTRUCTION

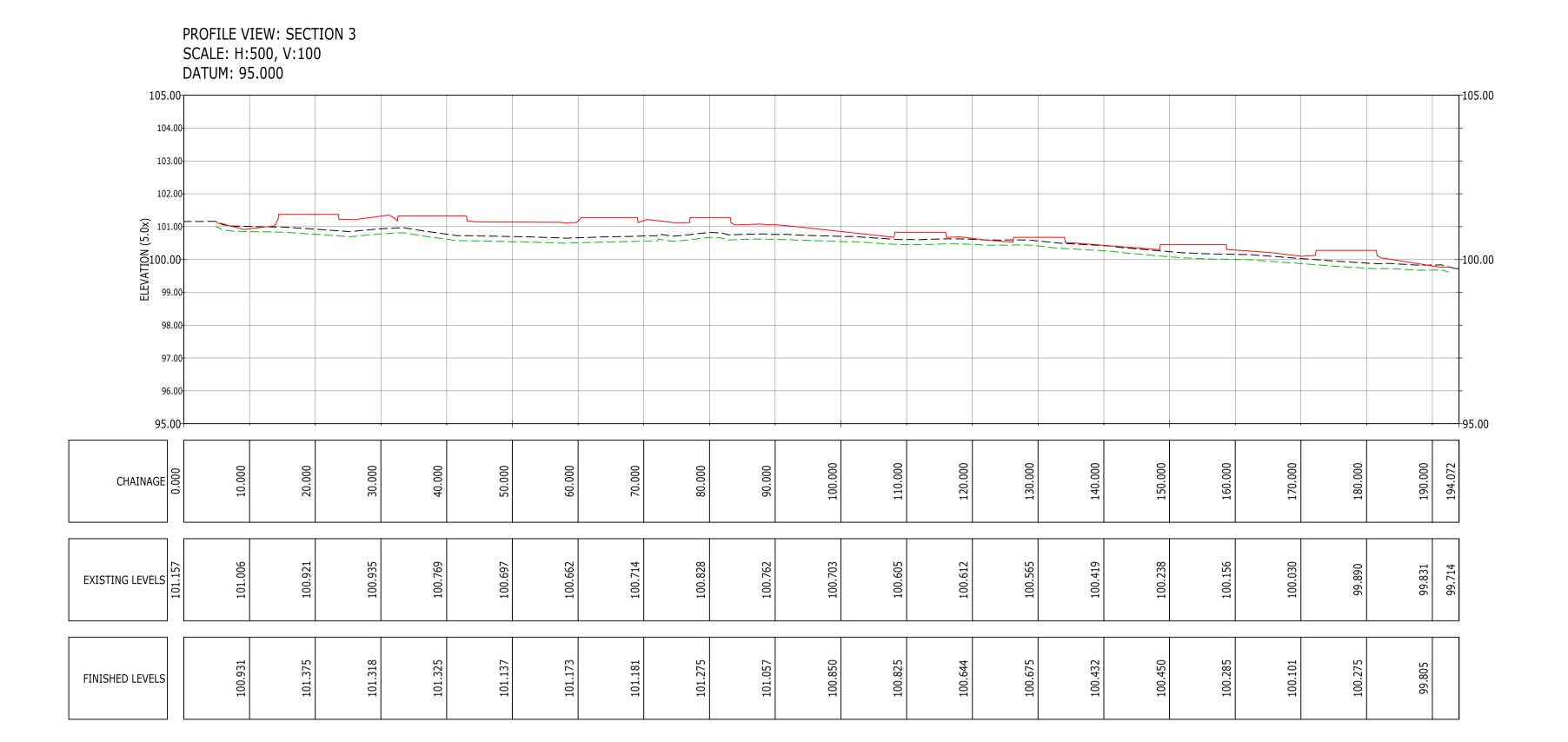
DRAFT

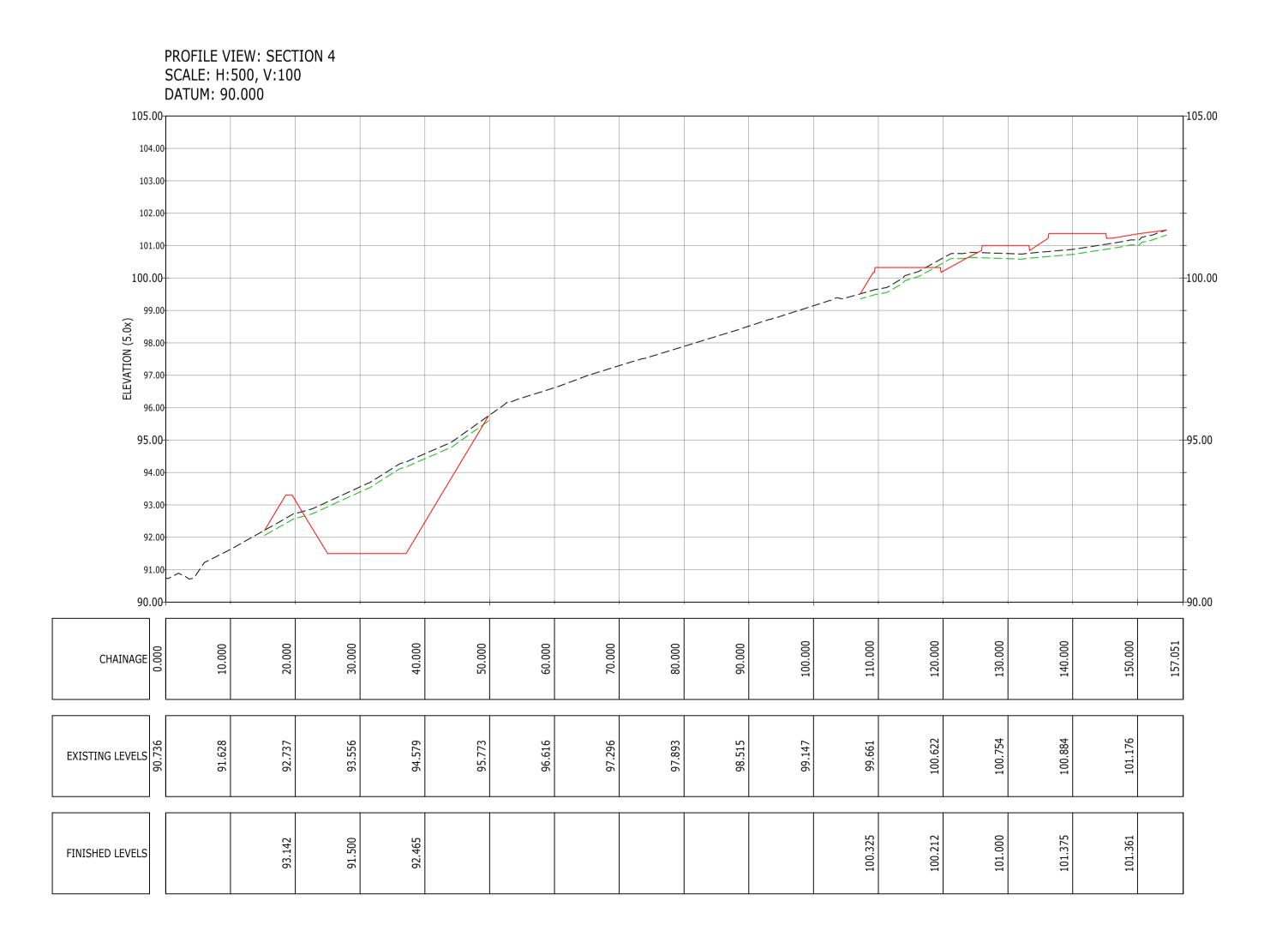


C00185-ACE-IG-XX-DR-C-P006

File Location: y:\ardent projects\162101 - cuffley hill, goffs oak (planning application)\technical\acad\drawings\c00185-ace-ig-xx-dr-c-p005-009 cut and fill.dwg

Scale: 1:500 Horz. @ A1





NOTES

- 1. DO NOT SCALE FROM THIS DRAWING. WORK FROM FIGURED DIMENSIONS ONLY.
- ALL DIMENSIONS, LEVELS AND SURVEY GRID CO-ORDINATES ARE TO BE CHECKED ON SITE AND THE ENGINEER NOTIFIED IMMEDIATELY OF ANY DISCREPANCIES PRIOR TO THE COMMENCEMENT OF THE WORKS.
- 3. DRAWING HAS BEEN BASED UPON TOPOGRAPHICAL SURVEY SURV 2329 REV B PRODUCED BY COUNTRYSIDE PROPERTIES DATED 24.07.18.
- 4. DRAWING HAS BEEN BASED ON SITE LAYOUT SL.01 REV P11 BY THRIVE ARCHITECTS DATED 07.06.21

LEGEND

PROPOSED GROUND

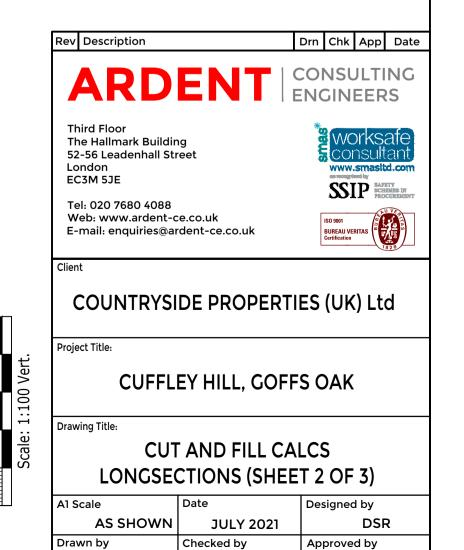
EXISTING GROUND

----- TOPSOIL STRIP

FOR CUT AND FILL CALCULATIONS REFER TO DRAWING: C00185-ACE-IG-XX-DR-C-P005



DRΔFT

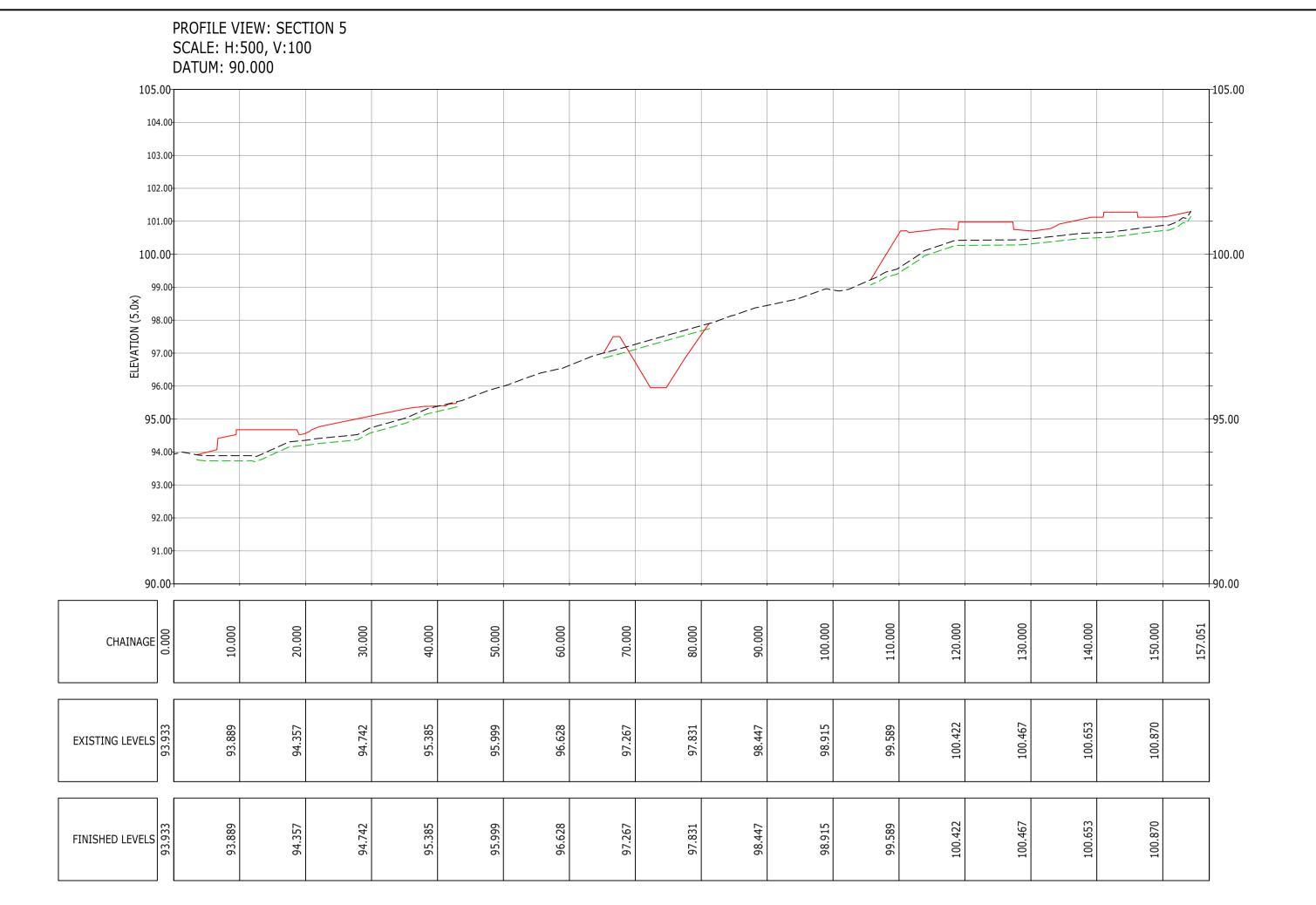


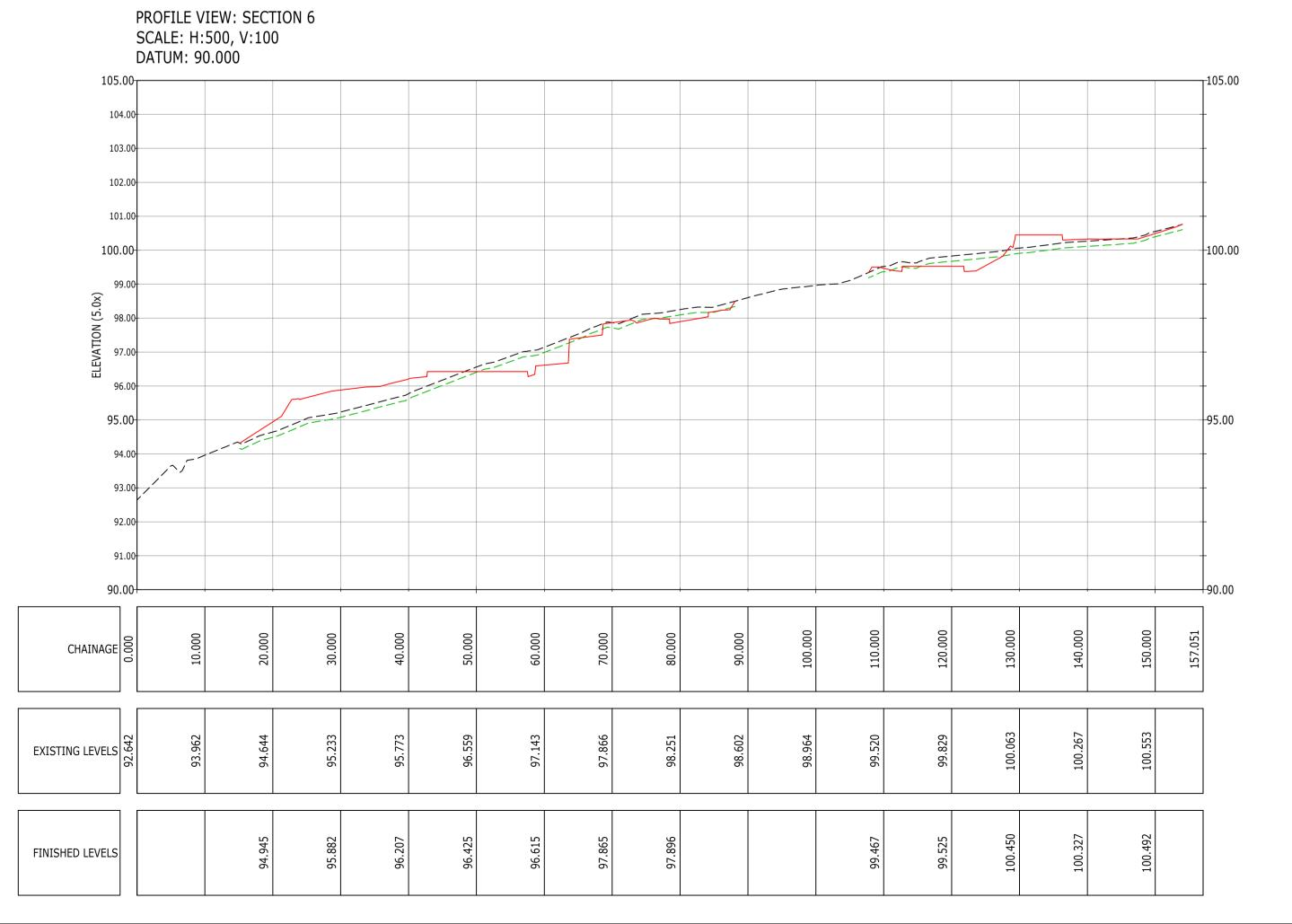
C00185-ACE-IG-XX-DR-C-P007

DSR

File Location: y:\ardent projects\162101 - cuffley hill, goffs oak (planning application)\technical\acad\drawings\c00185-ace-ig-xx-dr-c-p005-009 cut and fill.dwg

Scale: 1:500 Horz. @ A1





NOTES


- 1. DO NOT SCALE FROM THIS DRAWING. WORK FROM FIGURED DIMENSIONS
- ALL DIMENSIONS, LEVELS AND SURVEY GRID CO-ORDINATES ARE TO BE CHECKED ON SITE AND THE ENGINEER NOTIFIED IMMEDIATELY OF ANY DISCREPANCIES PRIOR TO THE COMMENCEMENT OF THE WORKS.
- 3. DRAWING HAS BEEN BASED UPON TOPOGRAPHICAL SURVEY SURV 2329 REV B PRODUCED BY COUNTRYSIDE PROPERTIES DATED 24.07.18.
- 4. DRAWING HAS BEEN BASED ON SITE LAYOUT SL.01 REV P11 BY THRIVE ARCHITECTS DATED 07.06.21


<u>LEGEND</u>

PROPOSED GROUND ---- EXISTING GROUND

---- TOPSOIL STRIP

FOR CUT AND FILL CALCULATIONS REFER TO DRAWING: C00185-ACE-IG-XX-DR-C-P005





CUFFLEY HILL, GOFFS OAK

Scale: 1:500 Horz. @ A1

CUT AND FILL CALCS LONGSECTIONS (SHEET 3 OF 3)

Designed by AS SHOWN **JULY 2021** Checked by Approved by Drawing Number C00185-ACE-IG-XX-DR-C-P008

Reproduced from/based upon Ordnance Survey material with the permission of the Controller of Her Majesty's Stationary Office, Crown Copyright Reserved. License No. 100044561

File Location: y:\ardent projects\162101 - cuffley hill, goffs oak (planning application)\technical\acad\drawings\c00185-ace-ig-xx-dr-c-p005-009 cut and fill.dwg