Introduction What is the identity of Waltham Cross



Redeveloped footpath

town

Waltham Cross Renaissance

Interesting Buildings



Fishpools– Landmark of



Introduction What is the Identity of Waltham Cross

Unclear Signage

Underused Spaces



Dominant Link Road



Empty Buildings



Waltham Cross Renaissance



Large, Randomly Placed Planters





Subways













Circa 1890



Circa 1970



Present Day

Waltham Cross Renaissance

Introduction Historic View of Waltham Cross

Childhood in Waltham Cross, 1940s

Waltham Cross back then was a wonderful village to grow up in. Sunday mornings only the sweet shop would be open at the top of Trinity Lane, named Foyles. You could walk up the High St and come across sheep being herded in the middle of the road, and all the traffic, well what there was of it, would come to a halt...

The High Street was full of hustle and bustle on a Saturday morning and I would have to go into the Co-op furniture shop. I would then go across the road to Collins grocers and butchers and give them a shopping list my mum had given me and wait for the merchandise to be packaged. Friday nights my mum and I would wait outside the Embassy pictures for my dad to come off the 310 bus from his job in Hoddesdon and we would all go to the pictures. On the way home he would give me a piggy back ride down Trinity Lane to Northfield Road where we lived as I was always tired.

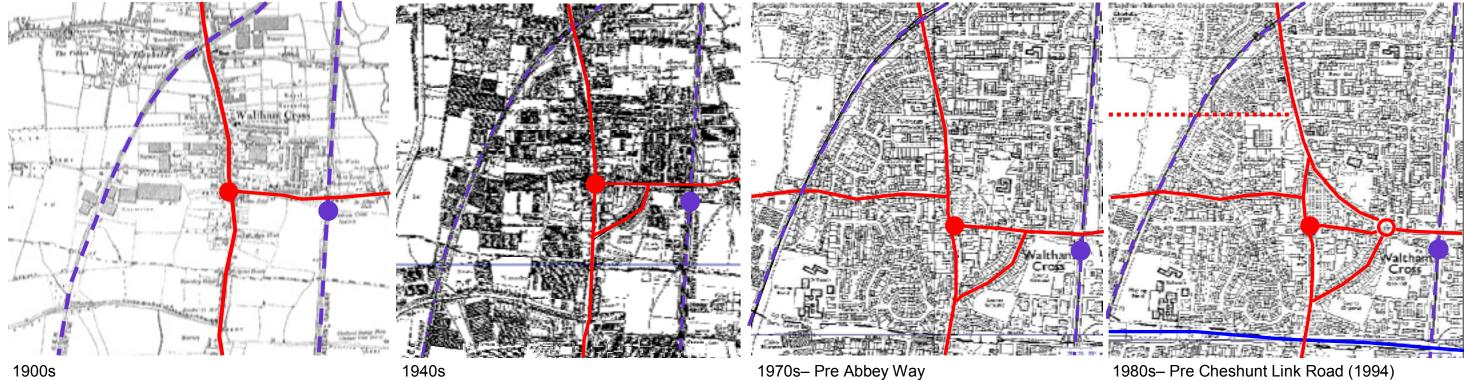
I went to Holy Trinity School in Trinity Lane where the block of flats now are and as it was a church school Holy Trinity Church was our place of worship. I was eventually married at the church.

I am very sad at the blight of Waltham Cross these days. Now a motorway runs through the town and the old shops and wonderful ways are gone.

Madeline (Clay) Rees



Introduction Historic Mapping of Waltham Cross



1291- Original Eleanor Cross erected

1840– Waltham Cross Railway Station opens

has expanded and remained ever since

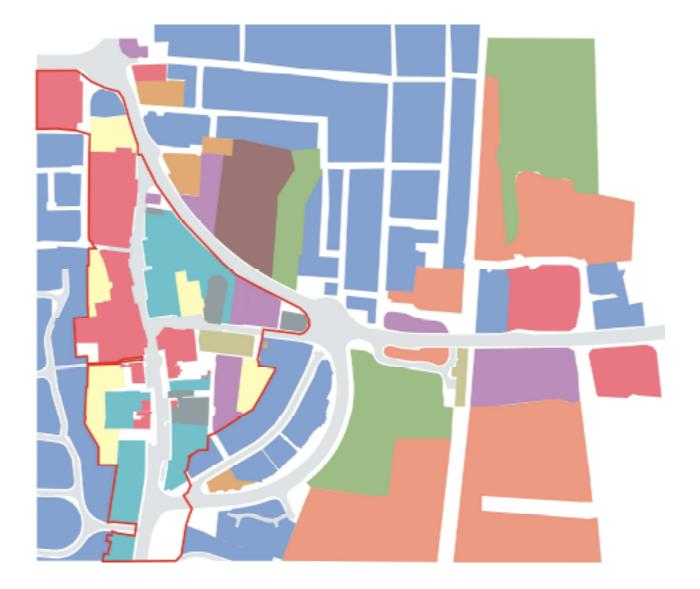
1968-73– Construction of Pavilion Shopping Centre

1981-1984: Construction of Holmesdale Tunnel

1994: Cheshunt Link Road Opened

- 1899– Earnest Fishpool establishes business in town centre, where it





Urban Design Analysis

Uses

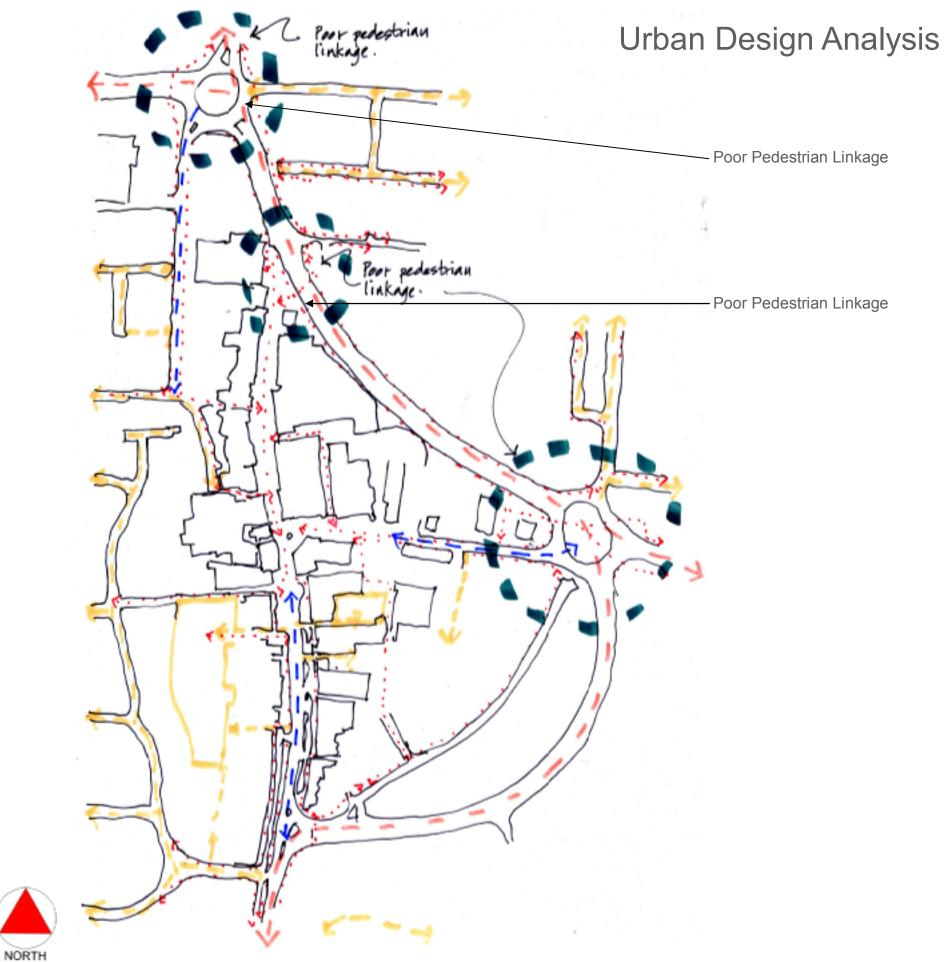
The uses plan indicates that the town has been broken down into zones of uses. The central business district of Waltham Cross is largely low grade retail or a mix of uses. The mix uses tend to be shops at ground level and residential units above. Although the Pavilion Centre includes offices, retail and residential with adjoining multi storey car park. The Pavilion Centre contains the chain stores such as WH Smith. Sainsbury acts as an anchor.

There is residential on the periphery of the town. To the west, the town consists of residential estates. There is a limited amount of community facilities to serve this community as the plan shows. There is also a lack of leisure facilities meaning that residents have to travel to use such facilities in neighbouring communities. This is due in part to the town position at the edge of two distinct areas. It is at the edge of both Hertfordshire and London. This marginalises the town and leaves it without a focus.

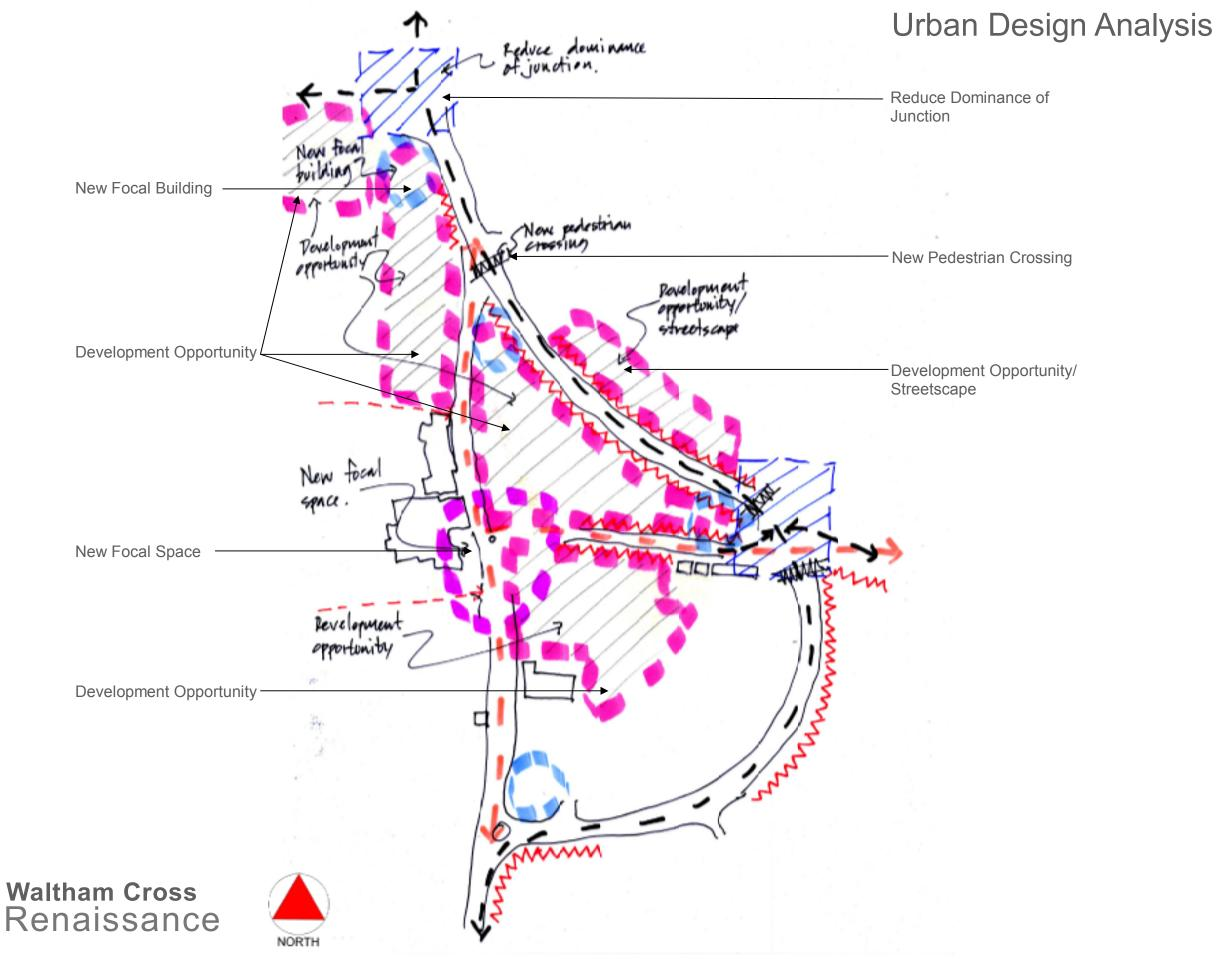
A vacuum needs to be filled that will serve the community.













Urban Design Analysis

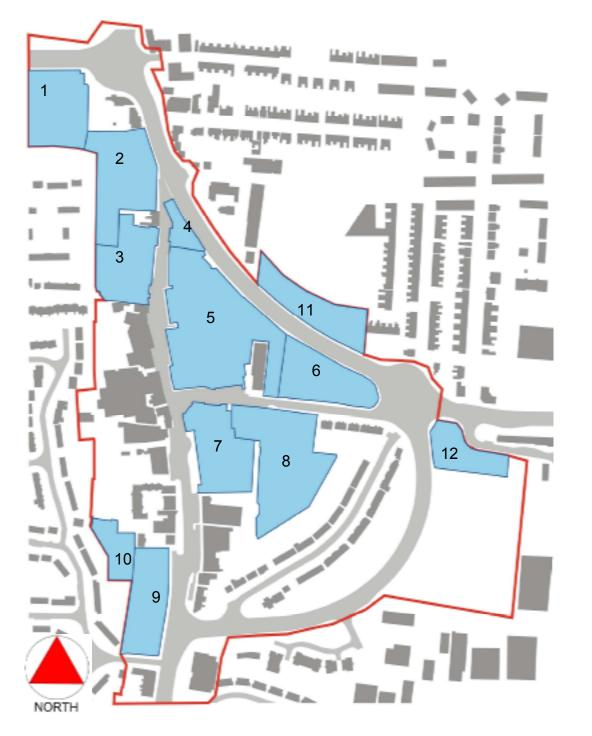
Identifying Opportunity Sites

improve the town centre.

.

- Homebase 1.
- 2. Wickes
- 133-147 The High Street 3.
- Land including 162 The Hi 4.
- 5. Pavilions Centre
- 33-55 Eleanor Cross Road 6.
- 7. Royal Mail and TFL site
- 8.
- 35-71 High Street 9.
- 10. Car park at r/o 35-71 High Street
- School and recreation ground 11.
- 12. Northern extent of playing field



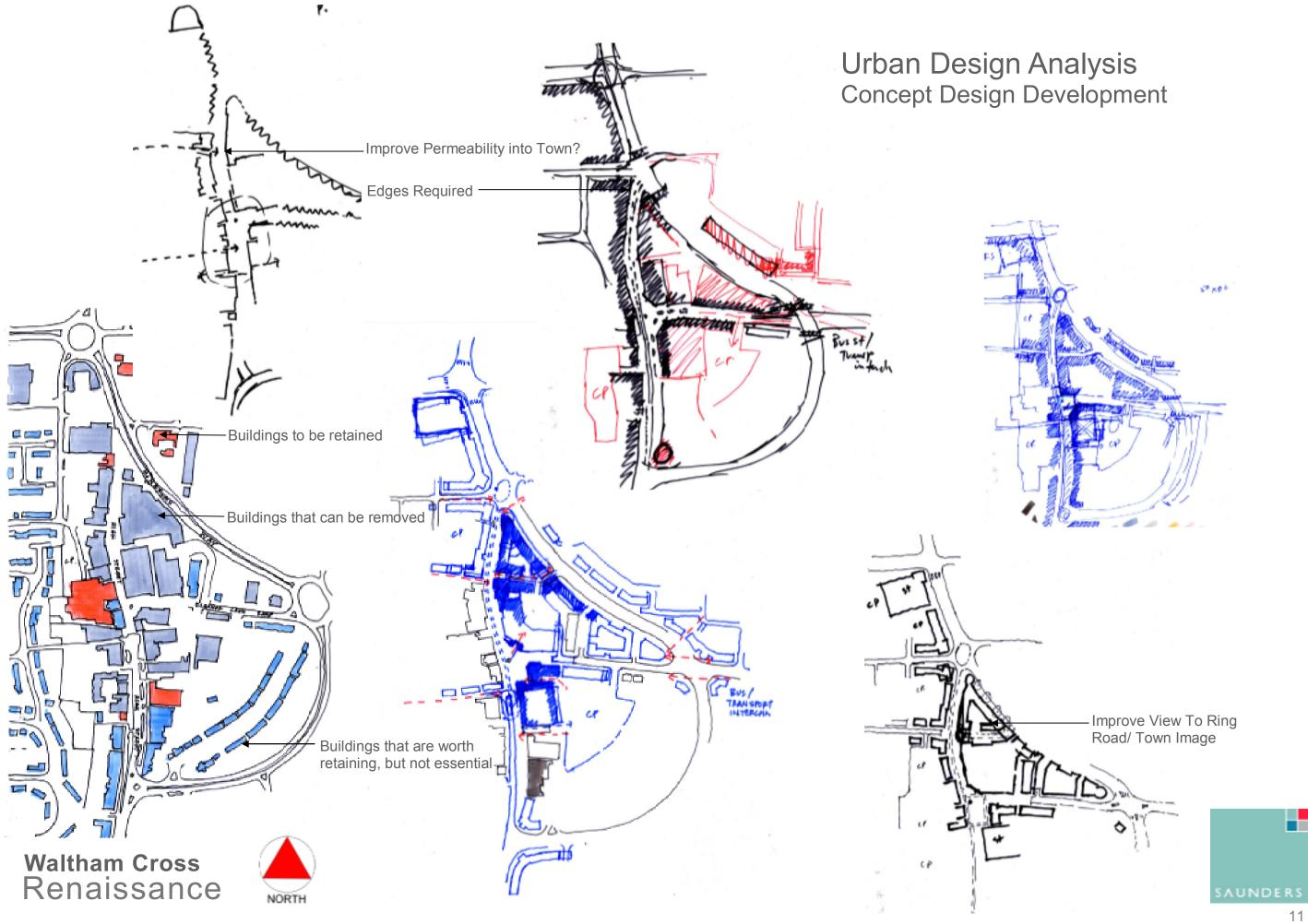


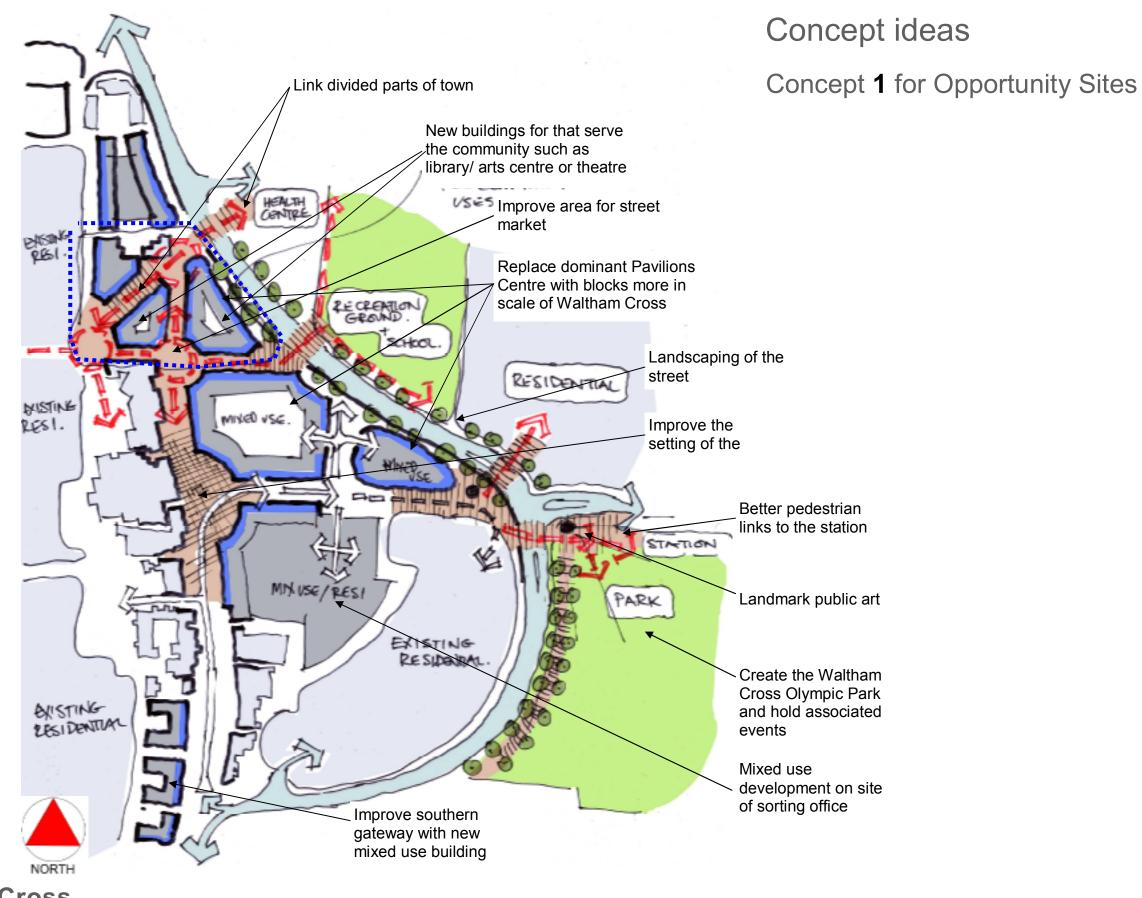
Waltham Cross Renaissance

We have identified several sites within the study area that could offer a development opportunity or a chance to intervene to

104-122 High Street & 1-6 Eleanor Cross Road









New signalised junction to replace dominant roundabout

New circa 30000 sq ft foodstore anchor together with town centre car parking

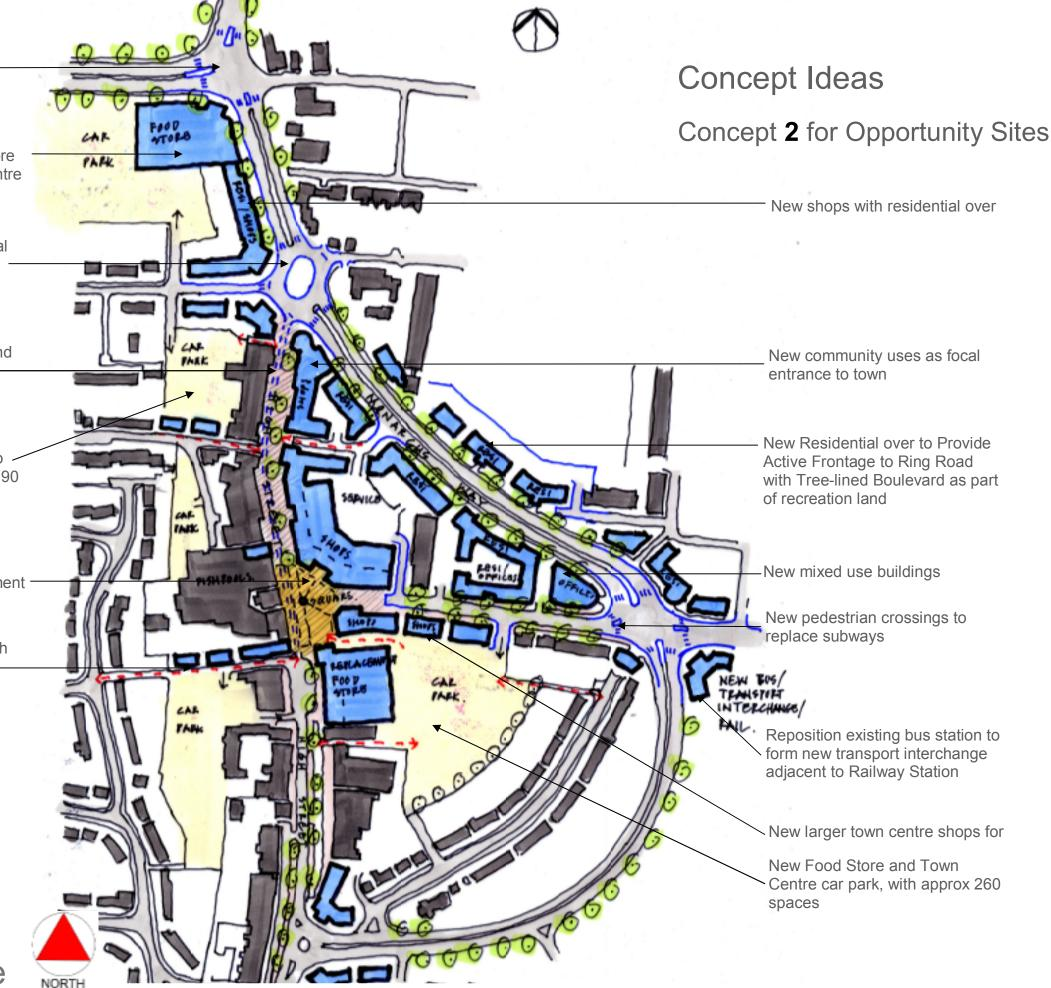
New roundabout for residential access to mark town centre

One way Access for Buses and Access for cars after 6:30pm-

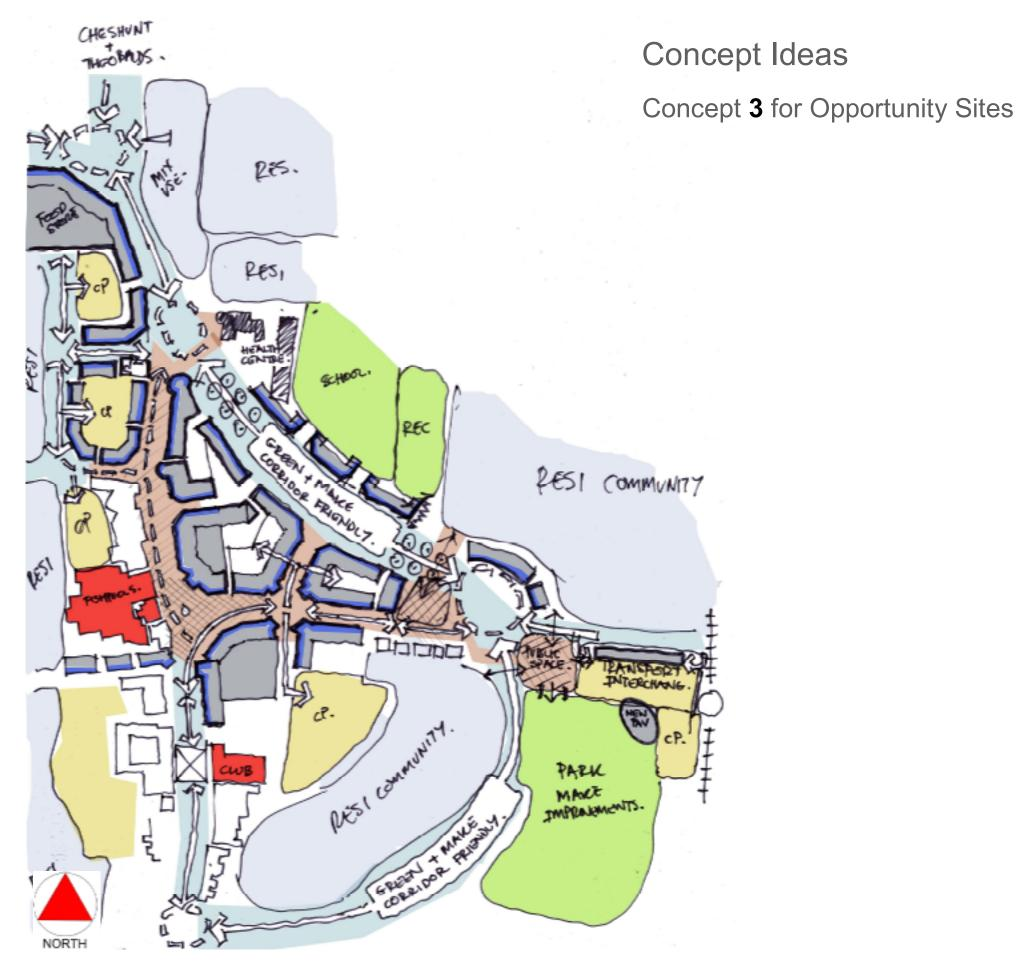
New Town Centre Car Park to current service areas, approx 90 spaces

New enlarged public space around Eleanor Cross monument

Reinforced pedestrian link with new residential -

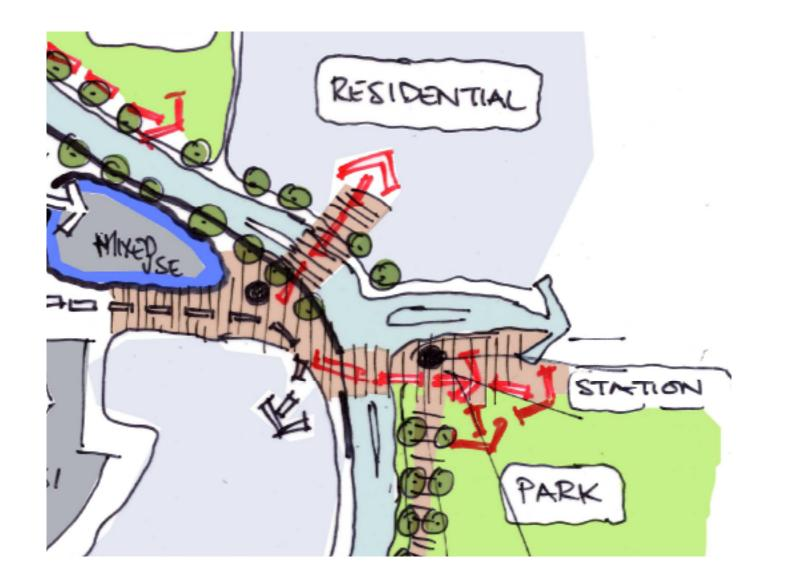








Concept ideas







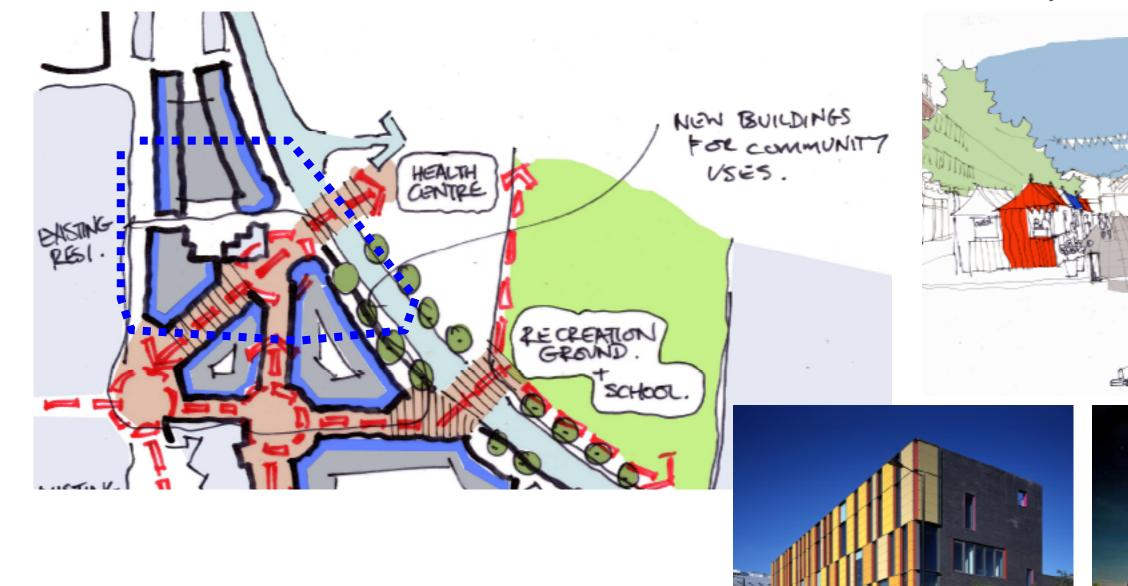


Concept 1 for Opportunity Sites: Transport

15

Concept ideas

Concept **1** for Opportunity Sites: Community and Market





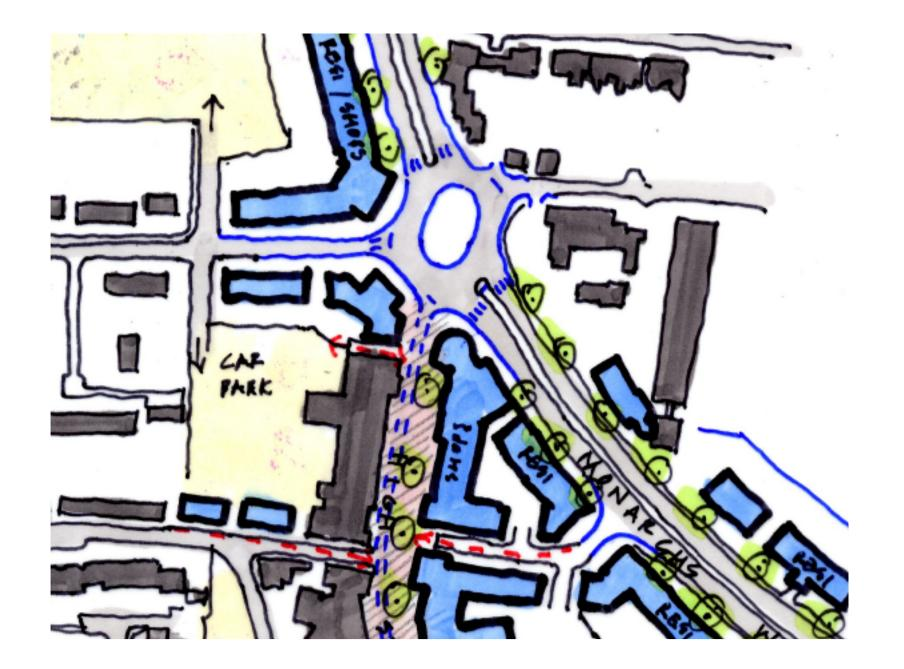






Concept Ideas

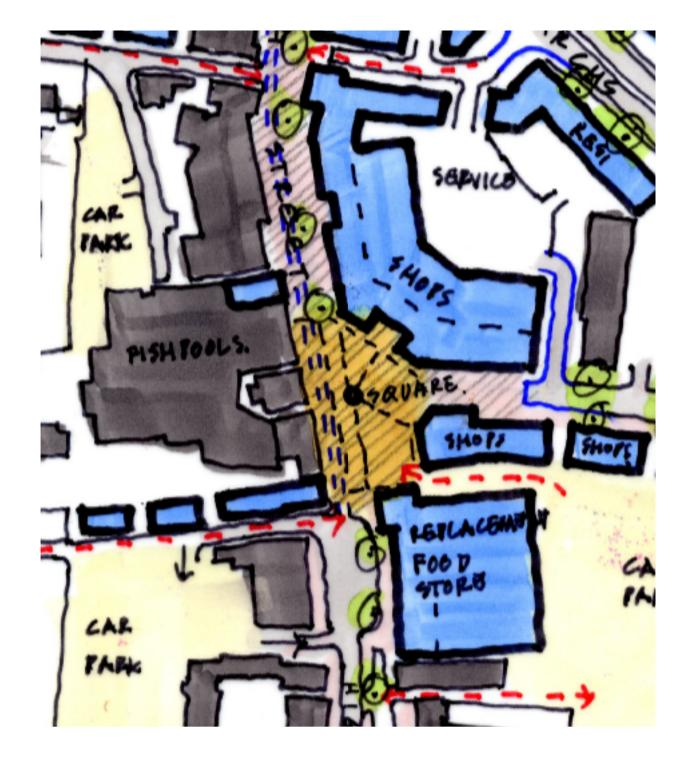
Concept 2 for Opportunity Sites







Concept Ideas Concept **2** for Opportunity Sites



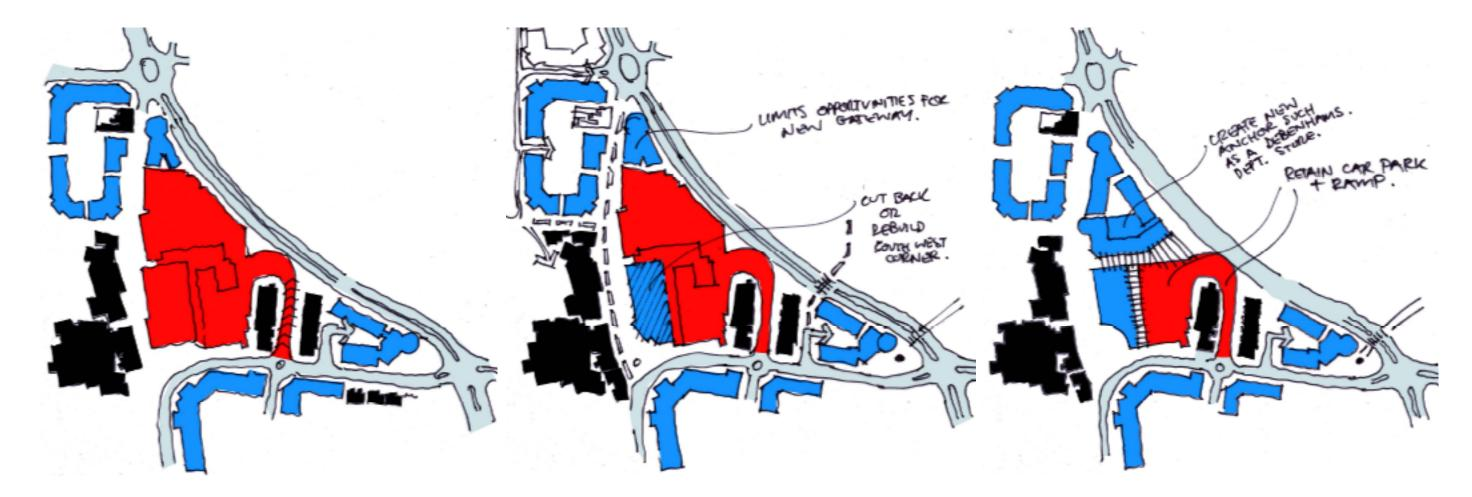






Concept Ideas

Adapting the Pavilion Centre



Option 1: Retain the Pavilion Centre and refurbish

- Limits development in town centre
- Retains corridor effect along Monarchs Way .
- Dwarfs Eleanor Cross .

.

Option 2: Demolish South West corner and rebuild

- Limits development in town centre .
- Retains corridor effect along Monarchs Way •
- Removes flats. •
- Creates improve setting around Eleanor Cross .

- Retains the multi-storey and ramp •

.

Waltham Cross Renaissance

Option 3: Demolish South West and Northern sections.

Provides greater opportunity for town centre development More expensive to demolish existing buildings



Concept Ideas

Supermarket

